PROJECT: SOUTHERN HIGHLANDS REGIONAL SHOOTING COMPLEX

ADDRESS: WATTLE RIDGE ROAD, HILL TOP

PROJECT NO.: 2015.1173

CLIENT: OFFICE OF SPORT

DRAWING LIST

A001 SHRSC LEGEND & NOTES

A101 SHRSC SITE PLAN

A102 500 METRE RANGE: ASSET PROTECTION ZONE (APZ)
A103 50 METRE RANGE: ASSET PROTECTION ZONE (APZ)

A103 50 METRE RANGE: ASSET PROTECTION ZONE (APZ A104 500 METRE RANGE: APZ CROSS SECTION

A105 50 METRE RANGE: APZ CROSS SECTION

A201 500 METRE RANGE: SITE PLAN

A202 500 METRE RANGE: ROOF PLAN A205 500 METRE RANGE: ELEVATION

A301 50 METRE RANGE: SITE PLAN

A302 50 METRE RANGE: ROOF PLAN A307 50 METRE RANGE: SECTION

A402 TYPICAL CONTROL POINT: ELEVATIONS AND SECTIONS

A801 SHRSC LANDSCAPE SITE PLAN

A802 LANDSCAPE PLAN: ACCESS ROAD

A803 LANDSCAPE PLAN: 50 METRE RANGE

A804 LANDSCAPE PLAN: 500 METRE RANGE 1

A805 LANDSCAPE PLAN: 500 METRE RANGE 2

A901 500 METRE RANGE: FIRING PLATFORM AND CONTROL POINT PERSPECTIVE

A902 500 METRE RANGE: CONTROL POINT SIDE ELEVATION

PERSPECTIVE
A903 500 METRE RANGE: FIRING PLATFORM (WEST FACING)

PERSPECTIVE

A904 500 METRE RANGE: FIRING PLATFORM ELEVATION

PERSPECTIVE

A905 50 METRE RANGE: FIRING PLATFORM & CONTROL POINT & BAY WALL CONSTRUCTION PERSPECTIVE

A906 50 METRE RANGE: CONTROL POINT ENTRY

A907 50 METRE RANGE: ELEVATIONS

A908 50 METRE RANGE: ELEVATIONS (WEST FENCING)

C-SC-101 EARTHWORKS PLAN

C-SC-201 CIVIL WORKS PLAN SHEET 1

C-SC-202 CIVIL WORKS PLAN SHEET 2 C-SC-203 CIVIL WORKS PLAN SHEET 3

C-SC-231 500MM RANGE BULLET PROJECTIONS

C-SC-251 SITEWORKS DETAIL SHEET 1

C-SC-252 SITEWORKS DETAIL SHEET 2 C-SC-401 ACOUSTIC IMPACT PLAN

SUMMARY OF CHANGES

500 METRE RANGE

NO.	AMENDMENTS	REF. PLAN	NOTES
1	WORKSHOP ADDED	A201	-
2	ECOMAX/ SEPTIC TANK RELOACTED	A201	-
3	CONTROL ROOM RELOCATED	A201	-
4	SOLAR PANELS ADDED	A202	-
5	SHOOTING PLATFORM LOWERED	A205	-
6	SPECTATOR AREA ADDED	A201	<u>-</u>
7	ADDITIONAL PARKING PROVIDED	A201	-
8	RANGE FLOOR REGRADED	A201	-
9	NEW MOUND ADDED	A101, A104	REFER TO CIVIL ENG. DETAIL C-SC-201, 202
10	STOP BUTT ANGLE AMENDED	A101	REFER TO CIVIL ENG. DETAIL C-SC-201, 251

50 METRE RANGE

NO.	AMENDMENTS	REF. PLAN	NOTES
1	ECOMAX/ WATER TANK/ SCEPTIC TANK ADDED	A301	-
2	SOLAR PANELS ADDED	A302	-
3	SPECTATOR AREA ADDED	A301	=
4	ADDITIONAL PARKING PROVIDED	A301	-
5	RANGE FLOOR REGRADED	A301	-
6	MOUND RESHAPED	A101, A105, A301, A302	REFER TO CIVIL ENG. DETAIL C-SC-203
7	STOP BUTT ANGLE AMENDED	A101, A301, A302, A307	REFER TO CIVIL ENG. DETAIL C-SC-203, 251



01 LOCATION PLAN
N.T.S.





REV	DESCRIPTION	DRAWN	CHECK	DATE
Е	SECTION 75W PLANS	BC	ST	MAY 16
F	SECTION 75W PLANS	ВС	ST	JUN 16
G	SECTION 75W PLANS / GENERAL AMENDMENTS	ВС	ST	JUN 16



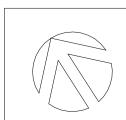


ADDRESS	PROJECT	JOB NUMBER	SCALES	SHEET
WATTLE RIDGE ROAD, HILL TOP	SOUTHERN HIGHLANDS REGIONAL SHOOTING COMPLEX	2015.1173	AS NOTED	A001/75W
CLIENT	DRAWING TITLE	DRAWN	DATE	REV
OFFICE OF SPORT	SHRSC LEGEND & NOTES	BC	JUN 16	(G)





REV	DESCRIPTION	DRAWN	CHECK	DATE
G	SECTION 75W PLANS	ВС	ST	MAY 16
Н	SECTION 75W PLANS	ВС	ST	JUN 16
I	SECTION 75W PLANS / HATCHING / UPDATED LEGEND	ВС	ST	JUN 16





	ADDR WA
fice Sport	OFF

ADDRESS	
WATTLE RIDGE ROAD, HILL TOP	
CLIENT	
OFFICE OF SPORT	

PROJECT
SOUTHERN HIGHLANDS REGIONAL SHOOTING COMPLEX
DRAWING TITLE
SHRSC SITE PLAN
DOB NUMBER
2015.1173
DRAWN
BC

SCALES SHEET
1:1500 @ A1 A101/75W

DATE REV
JUN 16 (I)



CONTROL POINT

FIRING PLATFORM

CAR PARKING

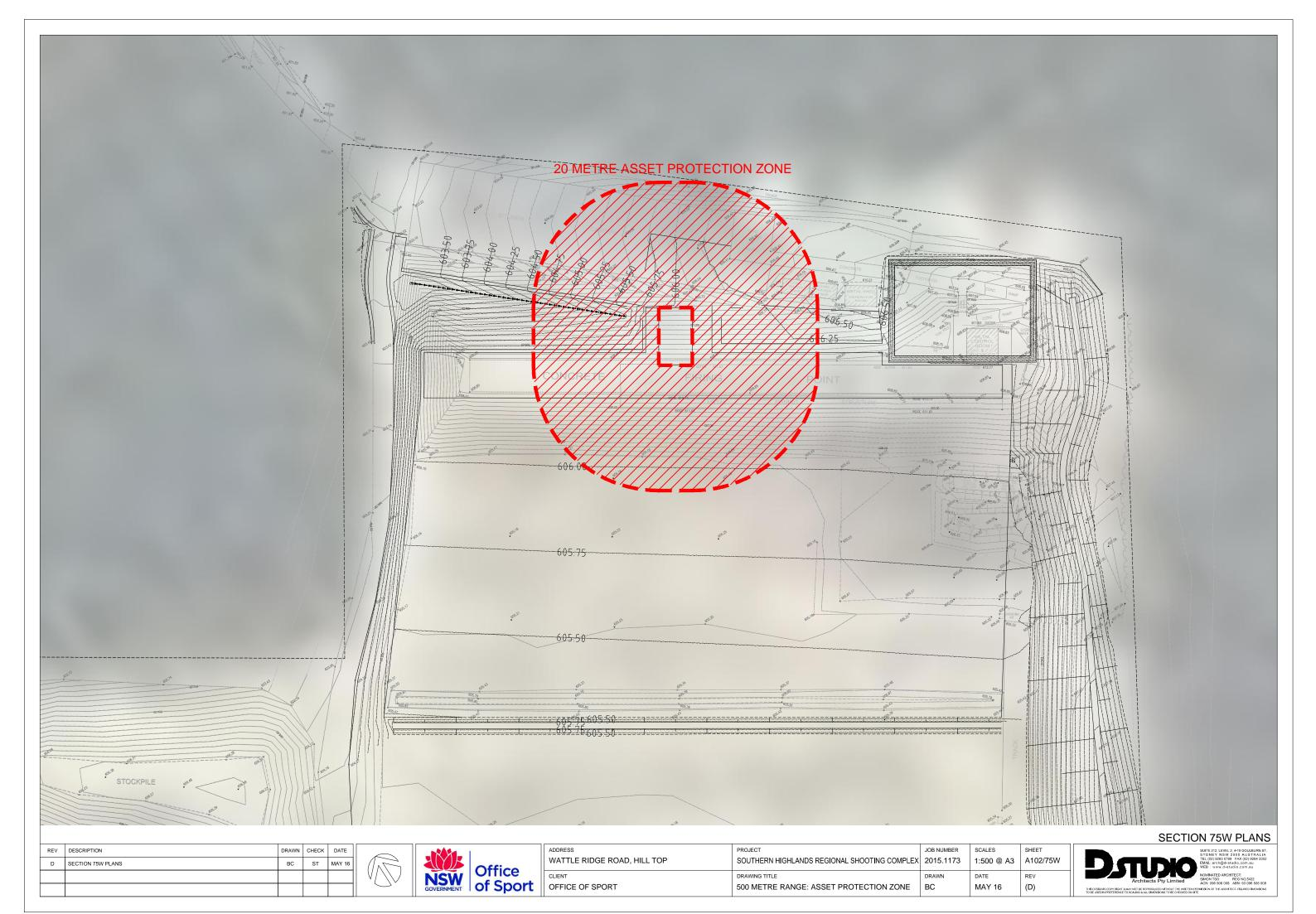
WORKSHOP

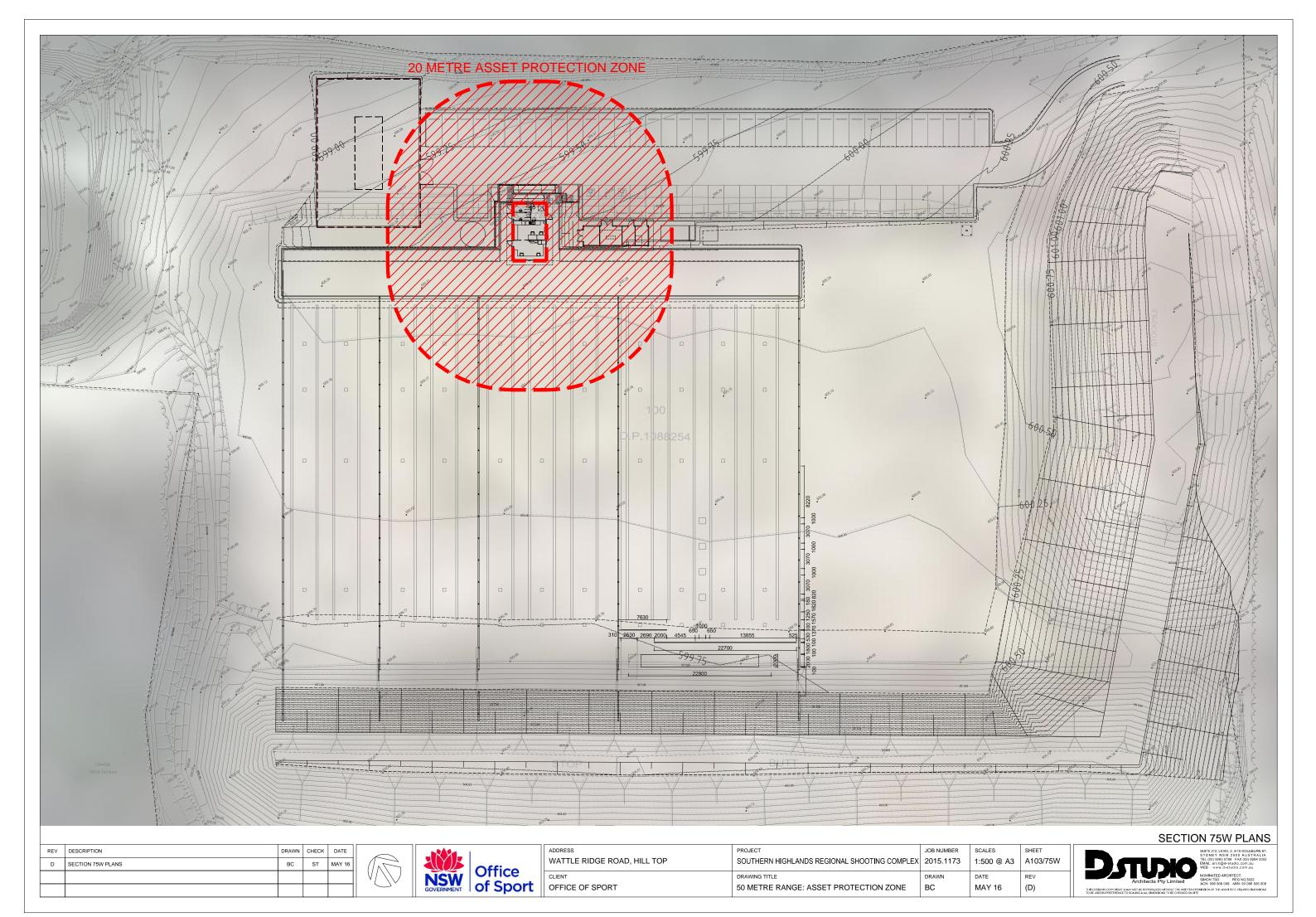
STOP BUTT

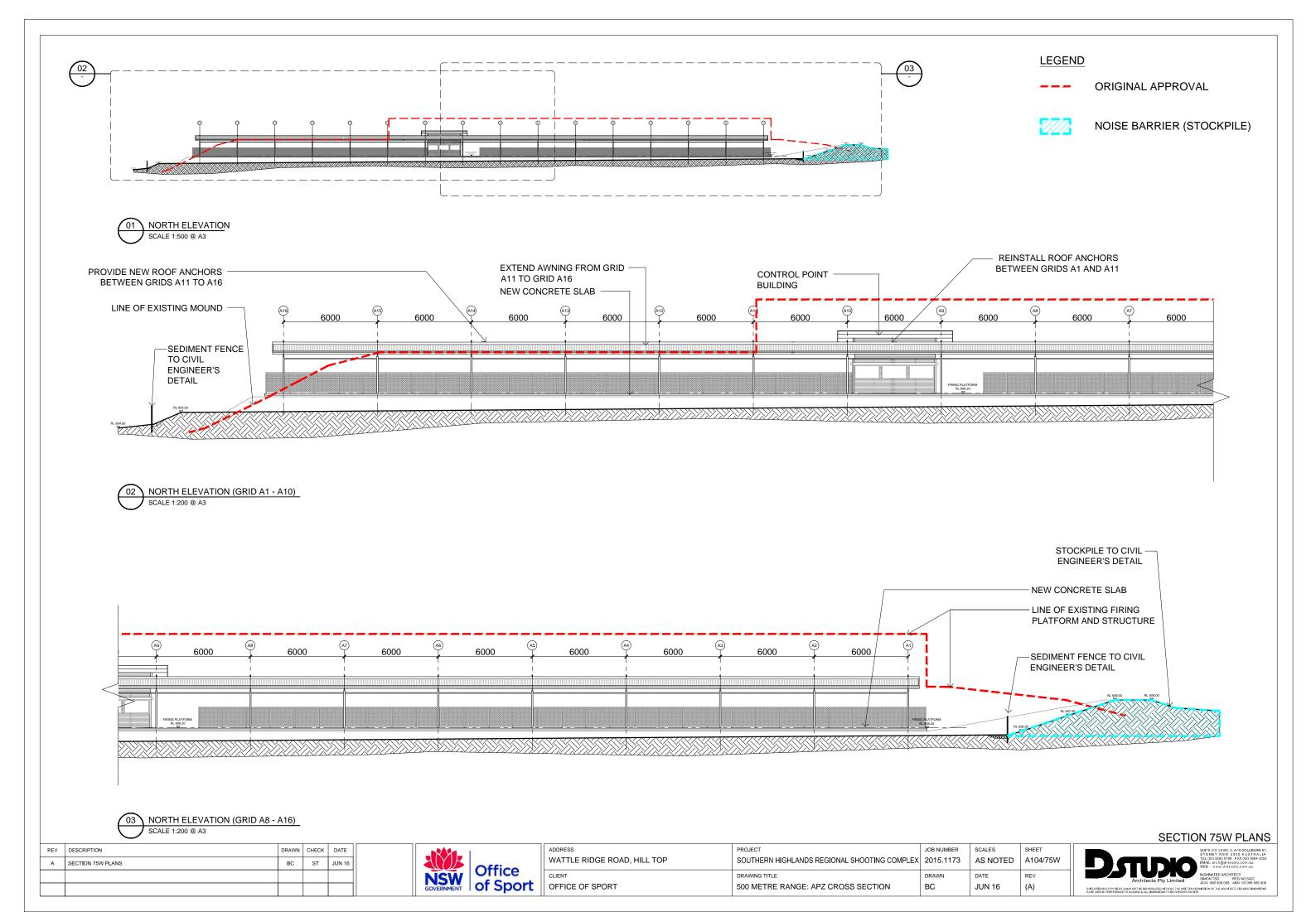
RANGE FLOOR

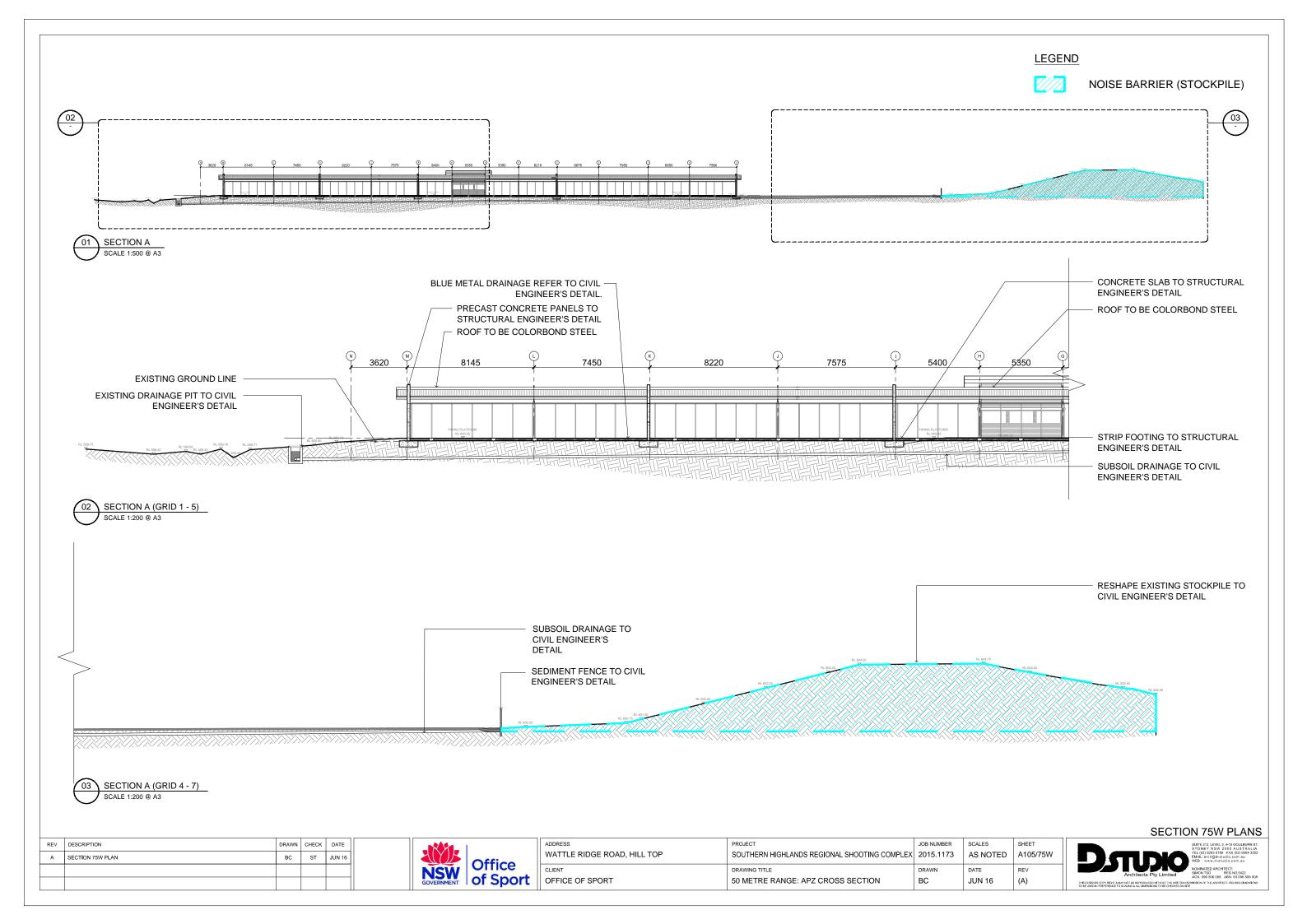
STOCKPILE / MOUND

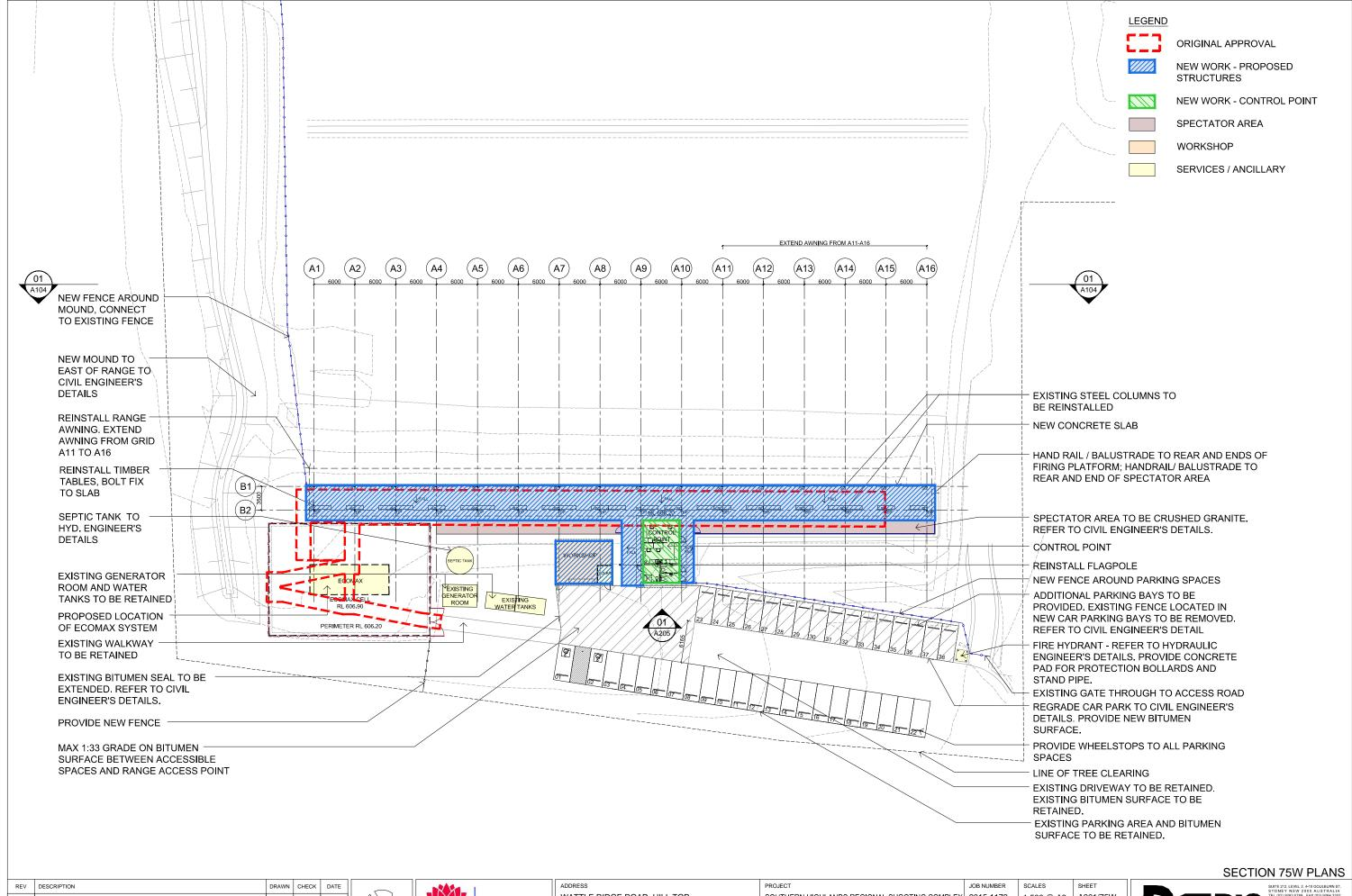
SECTION 75W PLANS











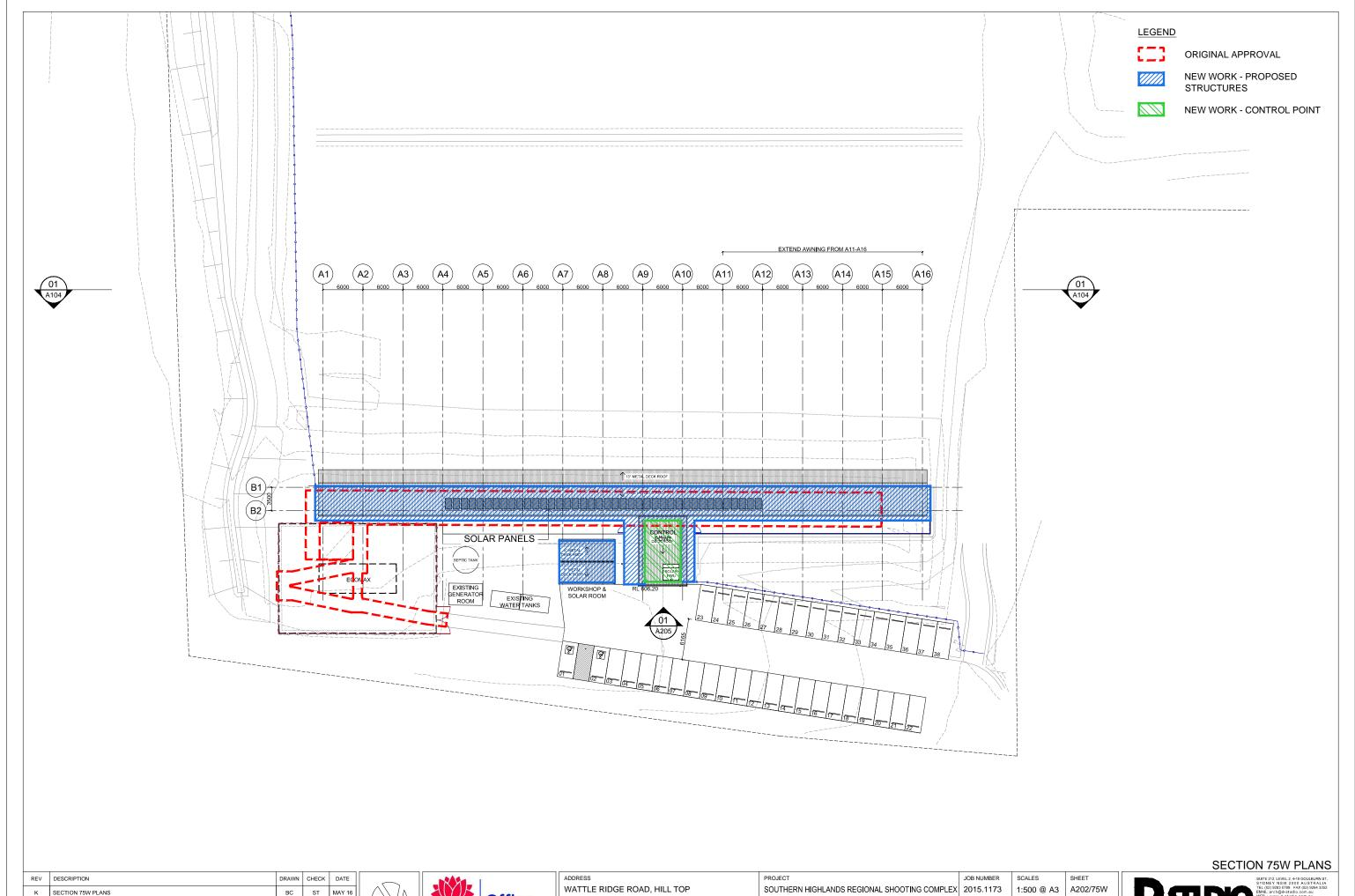
REV	DESCRIPTION	DRAWN	CHECK	DATE
М	SECTION 75W PLANS	ВС	ST	MAY 16
N	SECTION 75W PLANS / UPDATED LEGEND	вс	ST	JUN 16





ADDRESS WATTLE RIDGE ROAD, HILL TOP	PROJECT SOUTHERN HIGHLANDS REGIONAL SHOOTING COMPLEX	JOB NUMBER 2015.1173	SCALES 1:500 @ A3	SHEET A201/75W
CLIENT	DRAWING TITLE	DRAWN	DATE	REV
OFFICE OF SPORT	500 METRE RANGE: SITE PLAN	BC	JUN 16	(N)







SECTION 75W PLANS

SECTION 75W PLANS / UPDATED LEGEND





ADDRESS WATTLE RIDGE ROAD, HILL TOP	PROJECT SOUTHERN HIGHLANDS REGIONAL SHOOTING COMPLEX	JOB NUM 2015.1
CLIENT	DRAWING TITLE	DRAWN
OFFICE OF SPORT	500 METRE RANGE: ROOF PLAN	вс



REV

(L)

DATE JUN 16

