# SOUTHERN HIGHLANDS REGIONAL SHOOTING COMPLEX

800M RANGE COMPLIANCE NOISE MONITORING APRIL 2019

REPORT NO. 08084-NT-800M-2 VERSION A

**APRIL 2019** 

#### PREPARED FOR

OFFICE OF SPORT
6 B FIGTREE DRIVE
SYDNEY OLYMPIC PARK NSW 2127



#### DOCUMENT CONTROL

Version	Status	Date	Prepared By	Reviewed By
А	Final	12 April 2019	Peter Thang	Neil Gross

#### Note

All materials specified by Wilkinson Murray Pty Limited have been selected solely on the basis of acoustic performance. Any other properties of these materials, such as fire rating, chemical properties etc. should be checked with the suppliers or other specialised bodies for fitness for a given purpose. The information contained in this document produced by Wilkinson Murray is solely for the use of the client identified on the front page of this report. Our client becomes the owner of this document upon full payment of our **Tax Invoice** for its provision. This document must not be used for any purposes other than those of the document's owner. Wilkinson Murray undertakes no duty to or accepts any responsibility to any third party who may rely upon this document.

#### **Quality Assurance**

Wilkinson Murray operates a Quality Management System which complies with the requirements of AS/NZS ISO 9001:2015. This management system has been externally certified by SAI Global and Licence No. QEC 13457 has been issued.



#### **AAAC**

This firm is a member firm of the Association of Australasian Acoustical Consultants and the work here reported has been carried out in accordance with the terms of that membership.



#### Celebrating 50 Years in 2012

Wilkinson Murray is an independent firm established in 1962, originally as Carr & Wilkinson. In 1976 Barry Murray joined founding partner Roger Wilkinson and the firm adopted the name which remains today. From a successful operation in Australia, Wilkinson Murray expanded its reach into Asia by opening a Hong Kong office early in 2006. Today, with offices in Sydney, Newcastle, Wollongong, Orange, Queensland and Hong Kong, Wilkinson Murray services the entire Asia-Pacific region.



## **TABLE OF CONTENTS**

			Page
GLO	SSARY (	OF ACOUSTIC TERMS	
1	INTRO	DDUCTION	1
2	SITE D	DESCRIPTION	2
3	NOISE	ASSESSMENT	3
	3.1	Methodology	3
	3.2	Noise Monitoring Results	4
4	CONC	LUSION	5

**APPENDIX A – Noise Measurement Results** 

**APPENDIX B – Typical Noise Monitoring Setup** 

#### GLOSSARY OF ACOUSTIC TERMS

Most environments are affected by environmental noise which continuously varies, largely as a result of road traffic. To describe the overall noise environment, a number of noise descriptors have been developed and these involve statistical and other analysis of the varying noise over sampling periods, typically taken as 15 minutes. These descriptors, which are demonstrated in the graph below, are here defined.

**Maximum Noise Level (L**<sub>Amax</sub>) — The maximum noise level over a sample period is the maximum level, measured on fast response, during the sample period.

 $L_{A1}$  – The  $L_{A1}$  level is the noise level which is exceeded for 1% of the sample period. During the sample period, the noise level is below the  $L_{A1}$  level for 99% of the time.

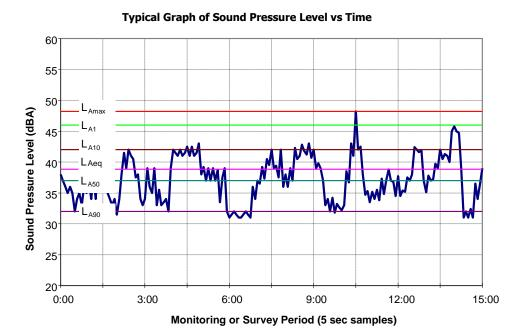
 $L_{A10}$  – The  $L_{A10}$  level is the noise level which is exceeded for 10% of the sample period. During the sample period, the noise level is below the  $L_{A10}$  level for 90% of the time. The  $L_{A10}$  is a common noise descriptor for environmental noise and road traffic noise.

 $L_{A90}$  – The  $L_{A90}$  level is the noise level which is exceeded for 90% of the sample period. During the sample period, the noise level is below the  $L_{A90}$  level for 10% of the time. This measure is commonly referred to as the background noise level.

 $L_{Aeq}$  — The equivalent continuous sound level ( $L_{Aeq}$ ) is the energy average of the varying noise over the sample period and is equivalent to the level of a constant noise which contains the same energy as the varying noise environment. This measure is also a common measure of environmental noise and road traffic noise.

**ABL** – The Assessment Background Level is the single figure background level representing each assessment period (daytime, evening and night time) for each day. It is determined by calculating the  $10^{th}$  percentile (lowest  $10^{th}$  percent) background level ( $L_{A90}$ ) for each period.

**RBL** – The Rating Background Level for each period is the median value of the ABL values for the period over all of the days measured. There is therefore an RBL value for each period – daytime, evening and night time.





#### 1 INTRODUCTION

This report summarises the results of the Compliance Noise Monitoring of the 800m range at the Southern Highlands Regional Shooting Complex (SHRSC), completed on 6 April 2019.

As part of its Conditions of Approval (MP 06\_0232 MOD 5), the SHRSC must complete attended noise monitoring quarterly in the first 12 months of operation of the 800m range and annually thereafter. Noise compliance was determined based on the methodology outlined in the NSW EPA document "Target Shooting Ranges: Application Note for Assessing Noise Compliance" (EPA Application Note).

Condition A9 also stipulates the Firearm Noise Limits and states the following:

The noise from firearms or use of the site must not exceed LZpeak 75dB at the following locations:

- a) At the south-western end of Rocky Waterholes Road, Hill Top (representing residences at 1, 2 and 4 Rocky Waterholes Road); and
- b) At Nattai Road, Hill Top, adjacent to the western entrance to the Wattle Ridge Farm (representing the existing residence).

The assessment of noise compliance from the Southern Highlands Regional Complex shall be undertaken in accordance with the EPA's Target Shooting Ranges: Application Note for Assessing Noise Compliance (2015).

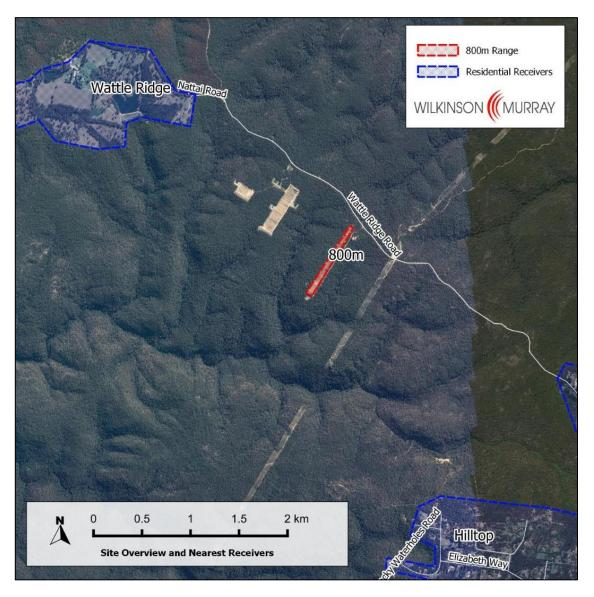


#### **2 SITE DESCRIPTION**

The SHRSC is located on Wattle Ridge Road, Hilltop, NSW. The complex is situated within the Nattai National Park. The complex currently consists of an 800m range, clubhouse, and an amenities block. The range currently only operates on weekends however, the existing approval allows for up to 4 days of operation a week.

The nearest residential receivers include Wattle Ridge Farm, located approximately 2.5km to the north-west, and Hilltop township located approximately 3km to the south-east. No notable topographical shielding is present between the range and receivers.

Figure 2-1 Site Overview and Nearest Receivers



#### 3 NOISE ASSESSMENT

#### 3.1 Methodology

Attended monitoring was completed between 1.00pm and 2.15pm on 6 April 2019. Wind speeds during the monitoring period was less than 5m/s at microphone height and were in a north-westerly direction, which is suitable for monitoring.

Measurements were conducted using a Brüel & Kjær Type 2250 Sound Level Meter and a SVAN 977A Sound Level Meter. Both meters conform to Australian Standard 1259 *Acoustics – Sound Level Meters* as a Type 1 Precision Sound Level Meter which has an accuracy suitable for field and laboratory use. The calibration of the meters was checked before and after the measurements with a Brüel & Kjær Type 4231 sound level calibrator and no significant drift was noted.

All equipment has been laboratory calibrated within the previous two years in accordance with our in-house Quality Assurance Procedures.

Both meters were set to measure  $L_{zPeak}$  levels in accordance with EPA's Application. Noise compliance was determined by the manual method described in the Application note.

Noise monitoring locations were selected to be consistent with Condition A9 of the Consent Conditions. An ARL Ngara was also installed near to the range to allow confirmation of the timing and number of shots fired.

Figure 3-1 presents monitoring locations relative to the site and receivers and Table 3-1 summarises the attended monitoring information. Photos of the monitoring set up are shown in Appendix B.

Table 3-1 Summary of Monitoring Setup

Location No.	Location	Logger	SN
L1	Wattle Ridge Farm	SVAN 977A	59633
L2	Rocky Waterhole	Brüel & Kjær 2250	3008381
L3	800m Range	ARL Ngara	878062

800m Range Monitoring Location Logger Location WILKINSON ((MURRAY 800m 0.5 1.5 2 km **Noise Monitoring Locations** 

Figure 3-1 Noise Monitoring Locations

### 3.2 Noise Monitoring Results

Table 3-2 summarises monitoring results. The raw data is summarised in Appendix A.

Table 3-2 Noise Monitoring Results – dB L<sub>zPeak</sub>

Location	No. of Shots	Cate	gory	Arithmetic	
	Measured	A	В	Average	
L1 Wattle Ridge	-	-	-	-	
L2 Rocky Waterhole	77	63	14	69	
L3 800m Range	>120	-	-	-	

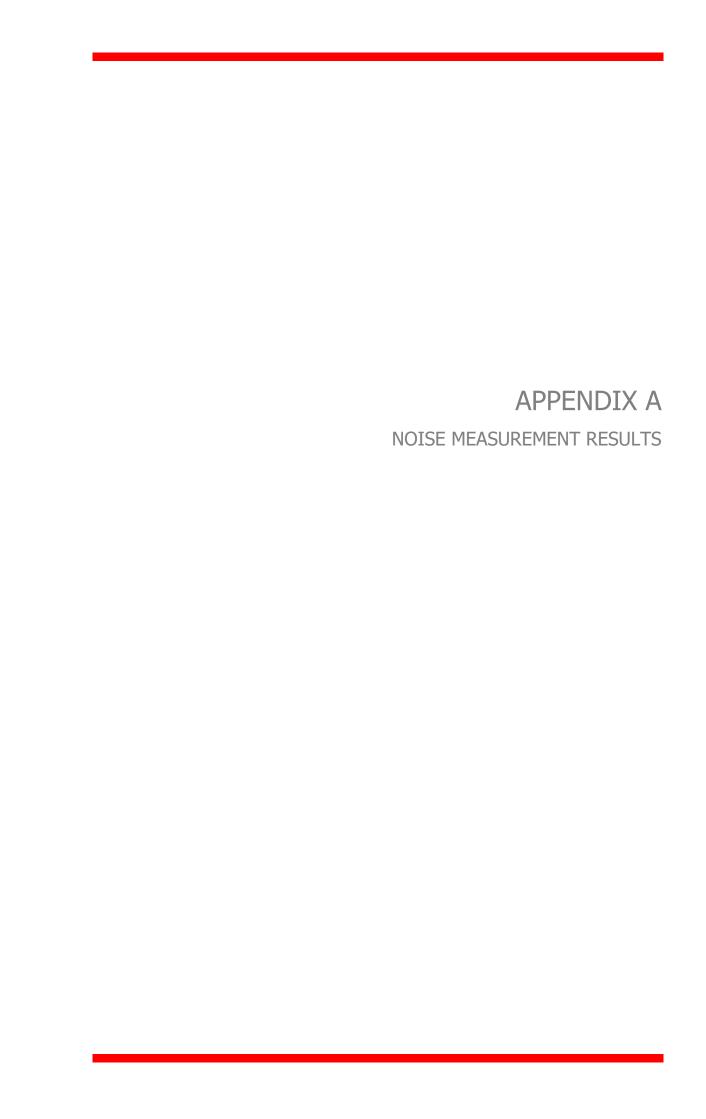
During monitoring, no shots were audible or measurable at the Wattle Ridge monitoring location. As more than 30 shots were fired on range and weather conditions were suitable, as per the Application Note, compliance has been demonstrated for operation of the 800m range when assessed at Wattle Ridge Farm.

From the noise monitoring results, the arithmetic average of the received shot levels when measured at Rocky Waterhole does not exceed the 75 L<sub>zPeak</sub> level stipulated by criteria.

#### 4 CONCLUSION

Wilkinson Murray has conducted noise monitoring of the operation of the 800m range at the Southern Highlands Regional Shooting Complex. Monitoring was conducted on 6 April 2019 between 1.00pm to 2.15pm. The results of the noise monitoring determined that the operation of the 800m range complies with relevant criteria when assessed at residential receivers and satisfies all conditions of consent relating to noise.





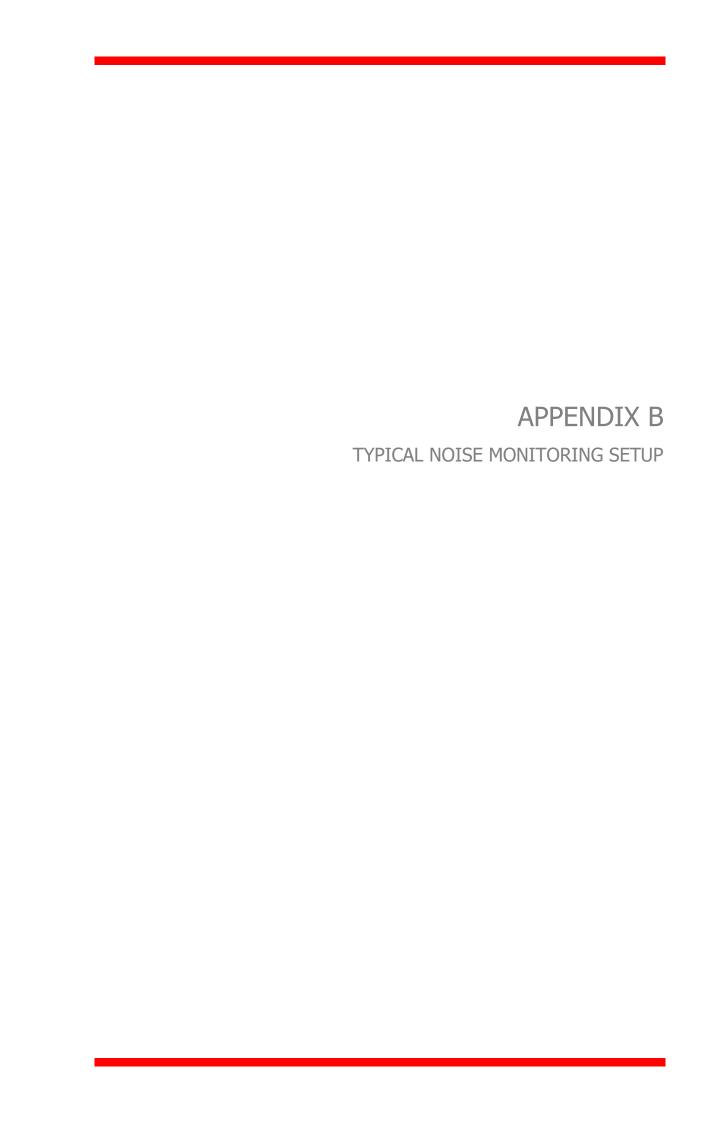
## **L2 – Rocky Waterholes Noise Monitoring Data**

No.	Pre-Shot L <sub>zPeak</sub>	Shot L <sub>zPeak</sub>	Difference	Category
1	58	68	10	A
2	55	62	7	A
3	64	72	8	Α
4	57	66	9	A
5	62	72	10	A
6	69	76	7	A
7	57	61	4	A
8	64	66	2	В
9	59	65	6	A
10	59	60	1	В
11	59	60	1	В
12	62	68	6	A
13	63	68	5	A
14	70	75	5	A
15	71	75	4	A
16	66	72	6	A
17	52	58	6	Α
18	58	62	4	A
19	55	62	7	A
20	57	72	15	A
21	65	69	4	A
22	65	73	8	A
23	58	72	14	A
24	68	73	5	A
25	68	74	6	A
26	70	74	4	A
27	69	71	2	В
28	60	64	4	A
29	68	74	6	A
30	65	68	3	В
31	68	71	3	В
32	60	68	8	A
33	63	69	6	A
34	66	70	4	А
35	65	74	9	A
36	68	70	2	В
37	75	79	4	A
38	64	71	7	A
39	64	70	6	A
40	66	68	2	В
41	56	62	6	A
42	57	63	6	А



No.	Pre-Shot L <sub>zPeak</sub>	Shot L <sub>zPeak</sub>	Difference	Category
43	57	65	8	А
44	62	68	6	Α
45	59	66	7	Α
46	61	68	7	Α
47	59	65	6	Α
48	59	62	3	В
49	68	76	8	Α
50	69	73	4	Α
51	68	73	5	Α
52	67	76	9	Α
53	60	78	18	Α
54	65	68	3	В
55	65	68	3	В
56	64	71	7	Α
57	64	72	8	Α
58	66	71	5	Α
59	72	76	4	Α
60	59	67	8	Α
61	66	68	2	В
62	64	75	11	Α
63	58	74	16	Α
64	68	70	2	В
65	69	72	3	В
66	62	66	4	Α
67	56	66	10	Α
68	59	64	5	Α
69	58	62	4	А
70	58	64	6	А
71	58	65	7	А
72	61	72	11	А
73	61	68	7	Α
74	57	63	6	А
75	58	68	10	Α
76	58	62	4	А
77	58	68	10	A
	Total no. of Cate			63
Total no. of Category B Shots				14
	69			





## Typical Noise Monitoring Setup — Wattle Ridge

