SOUTHERN HIGHLANDS REGIONAL SHOOTING COMPLEX

50M RANGE COMPLIANCE NOISE MONITORING APRIL 2019

REPORT NO. 08084-NT-50M-1 VERSION A

APRIL 2019

PREPARED FOR

OFFICE OF SPORT
6 B FIGTREE DRIVE
SYDNEY OLYMPIC PARK NSW 2127



DOCUMENT CONTROL

Version	Status	Date	Prepared By	Reviewed By
Α	Final	12 April 2019	Peter Thang	Neil Gross

Note

All materials specified by Wilkinson Murray Pty Limited have been selected solely on the basis of acoustic performance. Any other properties of these materials, such as fire rating, chemical properties etc. should be checked with the suppliers or other specialised bodies for fitness for a given purpose. The information contained in this document produced by Wilkinson Murray is solely for the use of the client identified on the front page of this report. Our client becomes the owner of this document upon full payment of our **Tax Invoice** for its provision. This document must not be used for any purposes other than those of the document's owner. Wilkinson Murray undertakes no duty to or accepts any responsibility to any third party who may rely upon this document.

Quality Assurance

Wilkinson Murray operates a Quality Management System which complies with the requirements of AS/NZS ISO 9001:2015. This management system has been externally certified by SAI Global and Licence No. OEC 13457 has been issued.



AAAC

This firm is a member firm of the Association of Australasian Acoustical Consultants and the work here reported has been carried out in accordance with the terms of that membership.



Celebrating 50 Years in 2012

Wilkinson Murray is an independent firm established in 1962, originally as Carr & Wilkinson. In 1976 Barry Murray joined founding partner Roger Wilkinson and the firm adopted the name which remains today. From a successful operation in Australia, Wilkinson Murray expanded its reach into Asia by opening a Hong Kong office early in 2006. Today, with offices in Sydney, Newcastle, Wollongong, Orange, Queensland and Hong Kong, Wilkinson Murray services the entire Asia-Pacific region.



TABLE OF CONTENTS

			Page	
GLO	SSARY	OF ACOUSTIC TERMS		
1	INTR	ODUCTION	1	
2	SITE DESCRIPTION			
3	NOISE ASSESSMENT			
	3.1	Methodology	3	
	3.2	Noise Monitoring Results	3	
4	CONC	CLUSION	4	

APPENDIX A – Typical Noise Monitoring Setup

GLOSSARY OF ACOUSTIC TERMS

Most environments are affected by environmental noise which continuously varies, largely as a result of road traffic. To describe the overall noise environment, a number of noise descriptors have been developed and these involve statistical and other analysis of the varying noise over sampling periods, typically taken as 15 minutes. These descriptors, which are demonstrated in the graph below, are here defined.

Maximum Noise Level (L_{Amax}) – The maximum noise level over a sample period is the maximum level, measured on fast response, during the sample period.

 L_{A1} – The L_{A1} level is the noise level which is exceeded for 1% of the sample period. During the sample period, the noise level is below the L_{A1} level for 99% of the time.

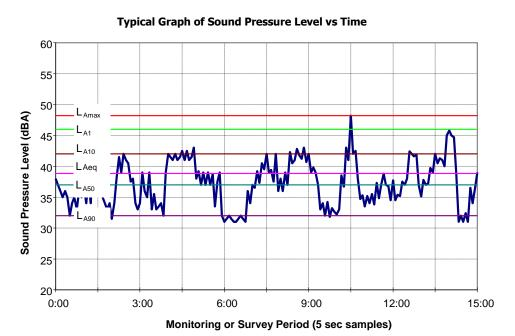
 L_{A10} – The L_{A10} level is the noise level which is exceeded for 10% of the sample period. During the sample period, the noise level is below the L_{A10} level for 90% of the time. The L_{A10} is a common noise descriptor for environmental noise and road traffic noise.

 L_{A90} – The L_{A90} level is the noise level which is exceeded for 90% of the sample period. During the sample period, the noise level is below the L_{A90} level for 10% of the time. This measure is commonly referred to as the background noise level.

 L_{Aeq} – The equivalent continuous sound level (L_{Aeq}) is the energy average of the varying noise over the sample period and is equivalent to the level of a constant noise which contains the same energy as the varying noise environment. This measure is also a common measure of environmental noise and road traffic noise

ABL – The Assessment Background Level is the single figure background level representing each assessment period (daytime, evening and night time) for each day. It is determined by calculating the 10^{th} percentile (lowest 10^{th} percent) background level (L_{A90}) for each period.

RBL – The Rating Background Level for each period is the median value of the ABL values for the period over all of the days measured. There is therefore an RBL value for each period – daytime, evening and night time.



1 INTRODUCTION

This report summarises the results of the Compliance Noise Monitoring of the 50m range at the Southern Highlands Regional Shooting Complex (SHRSC), completed on 7 April 2019.

As part of its Conditions of Approval (MP 06_0232 MOD 5), the SHRSC must complete attended noise monitoring quarterly in the first 12 months of operation of the 50m range and annually thereafter. Noise compliance was determined based on the methodology outlined in the NSW EPA document "Target Shooting Ranges: Application Note for Assessing Noise Compliance" (EPA Application Note).

Condition A9 also stipulates the Firearm Noise Limits and states the following:

The noise from firearms or use of the site must not exceed LZpeak 75dB at the following locations:

- a) At the south-western end of Rocky Waterholes Road, Hill Top (representing residences at 1, 2 and 4 Rocky Waterholes Road); and
- b) At Nattai Road, Hill Top, adjacent to the western entrance to the Wattle Ridge Farm (representing the existing residence).

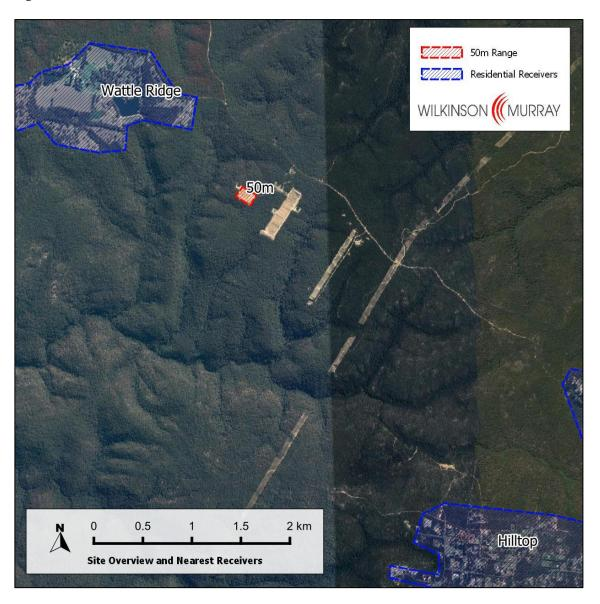
The assessment of noise compliance from the Southern Highlands Regional Complex shall be undertaken in accordance with the EPA's Target Shooting Ranges: Application Note for Assessing Noise Compliance (2015).

2 SITE DESCRIPTION

The SHRSC is located on Wattle Ridge Road, Hilltop, NSW. The complex is situated within the Nattai National Park. The complex currently consists of an 50m handgun range, a 500m rifle range, 800m rifle range, clubhouse, and an amenities block. The range currently only operates on weekends however, the existing approval allows for up to 4 days of operation a week.

The nearest residential receivers include Wattle Ridge Farm, located approximately 0.8km to the north-west of the 50m range, and Hilltop township located approximately 6.2km to the south-east of the 50m range. No notable topographical shielding is present between the range and receivers.

Figure 2-1 Site Overview and Nearest Receivers



3 NOISE ASSESSMENT

3.1 Methodology

Attended monitoring was completed between 11.15am and 12.15pm on 7 April 2019. Wind speeds during the monitoring period was less than 5m/s at microphone height and in a north-westerly direction, which is suitable for noise monitoring.

Measurements were conducted using a Brüel & Kjær Type 2250 Sound Level Meter and a SVAN 977A Sound Level Meter. Both meters conform to Australian Standard 1259 *Acoustics – Sound Level Meters* as a Type 1 Precision Sound Level Meter which has an accuracy suitable for field and laboratory use. The calibration of the meters was checked before and after the measurements with a Brüel & Kjær Type 4231 sound level calibrator and no significant drift was noted.

All equipment has been laboratory calibrated within the previous two years in accordance with our in-house Quality Assurance Procedures.

Both meters were set to measure L_{zPeak} levels in accordance with EPA's Application. Noise compliance was determined by the manual method described in the Application note.

Noise monitoring locations were selected to be consistent with Condition A9 of the Consent Conditions.

Figure 3-1 presents monitoring locations relative to the site and receivers and Table 3-1 summarises the attended monitoring information. Photos of the monitoring set up are shown in Appendix A.

Table 3-1 Summary of Monitoring Setup

Location No.	Location	Logger	SN
L1	Wattle Ridge Farm	Brüel & Kjær 2250	3008381
L2	Rocky Waterhole	SVAN 977A	59633

3.2 Noise Monitoring Results

A total of 54 shots was fired during the monitoring period, as reported by the Office of Sport representative. However, although audible, no shots were measurable at either monitoring locations.

As more than 30 shots were fired on range and weather conditions were suitable, as per the Application Note, compliance has been demonstrated for operation of the 50m range when assessed at both monitoring locations.



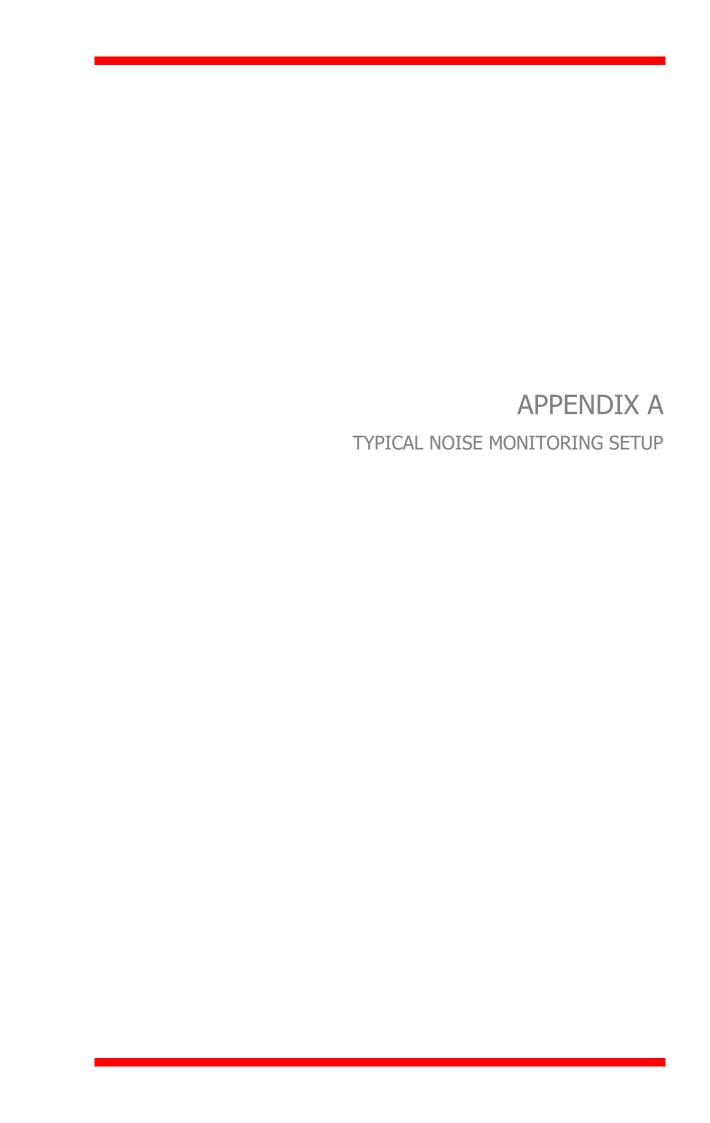
Monitoring Location
WILKINSON (MURRAY)

50m Range
Monitoring Location
WILKINSON (MURRAY)

Figure 3-1 Noise Monitoring Locations

4 CONCLUSION

Wilkinson Murray has conducted noise monitoring of the operation of the 50m range at the Southern Highlands Regional Shooting Complex. Monitoring was conducted on 7 April 2010 between 11.15am to 12.15pm. The results of the noise monitoring determined that the operation of the 50m range complies with relevant criteria when assessed at residential receivers and satisfies all conditions of consent relating to noise.



Typical Noise Monitoring Setup – Rocky Waterhole

